

PURCHASE AREA

COMPREHENSIVE ECONOMIC DEVELOPMENT STRATEGY





TABLE OF CONTENTS

EXECUTIVE SUMMARY

 Mission Statement	04
Executive Summary	05

REGIONAL SUMMARY BACKGROUND

 Demographics 	06
• Statistics	06
• SWOT Analysis	06

STRATEGIC DIRECTION

 Vision, Goals, Objectives 	07
• Action Plan	08
Evaluation Framework	08

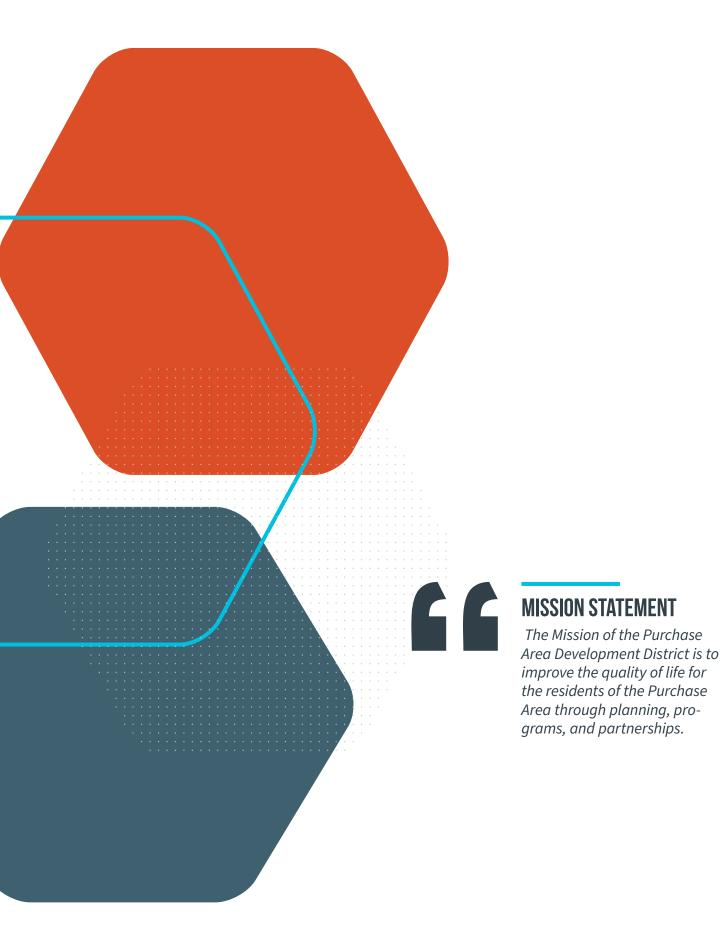
ECONOMIC RESILIENCE

 Planning for & implementing resilience 		08
•	Establishing information networks	08

COUNTY DATA & OBJECTIVES

•	Ballard County	10-11
•	Calloway County	12-13
•	Carlisle County	14-15
•	Fulton County	16-17
•	Graves County	18-19
•	Hickman County	20-21
•	Marshall County	22-23
•	McCracken County	24-25
		·

COMMITTEE MEMBERS





PURCHASE AREA DEVELOPMENT DISTRICT

EXECUTIVE SUMMARY

The Jackson Purchase Region is comprised of eight counties: Ballard, Calloway, Carlisle, Fulton, Graves, Hickman, McCracken, Marshall with a population of 196,799 and a combined land area of 2,394.8 square miles. The region is uniquely located, bordered by both the Mississippi and Ohio rivers as well as the Tennessee River and Kentucky Lake. The region is a haven for outdoor recreation and tourism with numerous state parks and historic sites.

The Purchase area has seen a slow increase in its overall population over the past few decades. The Purchase area labor force makes up just over 44 percent of its total population. Government, including education, are the leading occupations in the region followed by retail, healthcare/social services and manufacturing while also being a leader in agriculture. There is a growing need for a skilled, youthful workforce due to an aging population to help ease strains within local economies. The region provides incredible opportunities for recreation and tourism with countless miles of shoreline located on Kentucky Lake, Tennessee River as well as both the Ohio and Mississippi rivers and is home to numerous historic sites and state parks. The region is committed to education with 90% of citizens possessing at least a high school diploma and over 62% possessing at least some college education. The region makes continued efforts to improve its access

to transportation including the work on the I-69 corridor and is focused on continued development of multi-modal transportation while taking advantage of its unique access to waterways along both the Ohio, Mississippi and Tennessee Rivers. The region, like much of the country, has experienced a strain in the availability of affordable housing but has been exacerbated by the recent western Kentucky tornadoes of 2021. During this time of recovery, community leaders in the region are focused on using increased state and federal funding to address both the displacement of people and businesses affected by the natural disasters as well as focus on the improvement or replacement of aging infrastructure within the region. The Purchase Area Development District is committed to working with local community leaders accross the region to improve the quality of life for residents through planning, programs, and partnerships.

11

KEY AREAS OF FOCUS

There are many factors that go into growing and maintaining thriving communities and econmic growth. The primary areas of focus for the Jackson Purchase Region for the next 5 years as set out by community leaders and committee members are: Housing, Workforce and Transportation. These key areas are crucial to the continued support and development of strong communities within the region. Each area of focus has a specific vision, goal and objective that is obtainable through a collaborative effort.

3 KEY AREAS OF FOCUS
WORKFORCE
HOUSING
TRANSPORTATION

4

PURCHASE AREA REGIONAL

SUMMARY BACKGROUND

REGIONAL POPULATION 666 2021 POPULATION EST. **CHANGE SINCE 2010** 196.799 193,495<mark>195,436</mark>196,741 87.9% WHITE/CAUCASIAN BLACK/AFRICAN AMERICAN 2.3% HISPANIC /LATINO

HEDIONAL WORK DIGE STATS				
TOP 5 INDUSTRIES TOTAL	AL WORKERS			
 ALL GOVERNMENT RETAIL TRADE HEALTHCARE & SOCIAL ASSISTANCE MANUFACTURING ACCOMODATION & FOOD SERVICES 	12,976 11,623 10,693 10,067 8,907			
TOTAL LARDE FORCE LARDE FO	IRCE 0%			

87,086

source: census.gov

TOTAL **EMPLOYMENT** 82.966

TOTAL EMPLOYER **ESTABLISHMENTS**

4.644

source: kystats.ky.gov / census.gov

REGIONAL WORKEDROE STATS

IUIAL LABUK FUKCE LABUK FUKUE % OF POPULATION AGE 16+ 44.3%

RATE

4.7%

MEDIAN MONTHLY OWNER COSTS TOTAL UNEMPLOYED

4.120 \$660 MEDIAN GROSS RENT UNEMPLOYMENT

AVERAGE HOME VALUE

BUILDING PERMITS, *2021

source: census.gov

EDUCATION R

LESS THAN A HIGH SCHOOL DIPLOMA HIGH SCHOOL DIPLOMA

REGIONAL HOUSING STATS

OWNER-OCCUPIED HOUSING UNITS 66.577

OWNER-OCCUPIED HOUSING RATE 70.5%

TOTAL HOUSING UNITS *07/01/21

OR EQUIVALENT SOME COLLEGE OR ASSOCIATES DEGREE

BACHELOR'S DEGREE OR HIGHER

source: cedik.ca.uky.edu

INCOME 🐷

MEDIAN HOUSEHOLD \$44.790

15.6% PER CAPITA INCOME

\$28,274

source: census.gov

94.394

\$126,501

\$988

93

REGIONAL TRANSPORTATION



AVERAGE COMMUTE TIME TO WORK 20 MINUTES



ROUTE MILES OF

RAILROAD FREIGHT

200

NUMBER OF

POVERTY RATE



OF COMMUTERS WORKING IN OTHER COUNTIES 19.807 # OF COMMUTERS

WORKING IN THEIR COUNTY 59.430

ROUTE MILES OF PASSENGER RAIL TRANSIT 46



PRIMARY & **COMMERCIAL AIRPORTS**

TOTAL DOCKS

source: bts.gov (Bureau of Transportation)

STRENGTHS

- COST OF LIVING HOSPITALITY
- RECREATIONAL OPPORTUNITIES
- EDUCATION
- > COMMUNITY INVOLVEMENT > GEOGRAPHICAL LOCATION > Interstate access > Arts & Family Culture

WEAKNESSES

- AFFORDABLE HOUSING > ACCESS TO MASS TRANSIT
- > AGING WORKFORCE
- LIVING WAGE EMPLOYMENT
- > AGING INFRASTRUCTURE > Funding availability
- LACK OF SKILLED WORKFORCE
- ELDERLY SERVICES

OPPORTUNITIES

- RECREATIONAL TOURISM
- DEVELOPING WORKFORCE
- INDUSTRIAL DEVELOPMENT AGRICULTURE
- INFRASTRUCTURE INVESTMENT MULTI-MODAL TRANSPORTATION

THREATS

- HOUSING AVAILABILTY SEVERE WEATHER
- POVERTY LACK OF COMMUNITY FUNDING
- LACK OF SKILLED WORKFORCE **INCOME DISPARITIES**
- AGING INFRASTRUCTURE

PURCHASE AREA REGIONAL

STRATEGIC DIRECTION

The Purchase area is committed to the community and economic growth of the region. To facilitate the continued development of local communities it is vital for there to be a vibrant, highly skilled workforce supported by available affordable housing and the ability to transport people, goods and services efficiently. Workforce, Housing & Transportation are the three key focus areas of the reaion to best improve local communities and foster economic growth and development.

WORKFORCE

VISION:

Collaborate with federal, state, and regional workforce organizations to ensure that local communities are building a skilled workforce.

To strengthen the alignment of employment, training, and education programs, and to promote individual and economic growth of the Workforce Innovation and Opportunity Act of 2014.

OB JECTIVE:

The Purchase ADD, as the One-Stop Operator and Direct-Service Provider for the West Kentucky Workforce Board will coordinate the operations and services of the Kentucky Career Center System. We want to promote Kentucky's targeted industries and their high-demand occupations to the region's job seekers, providing job search and training assistance to low-income adults, dislocated workers, and youth while meeting established workforce performance outcomes.

HOUSING

To establish an environment that encourages affordable single family, multi-family and mixed used development through economic incentive and regional collaboration.

To structure regional housing development plans for counties utilizing current market conditions, future projections, and regional housing needs assessment.

Complete a regional housing study to better understand the full housing needs and impacts on the community in order to better address present and future housing issues.



TRANSPORTATION

VISION:

Advocate for regional transportation infrastructure & encourage safe & efficient access for all modes of travel between residential, industrial, business, civic and recreational facilities.

Advocate & promote a balanced, multi-modal transportation system to serve the local & regional movement of people, freight & services that supports & strengthens economic vitality & competitiveness of the region. Improve the ability of local communities to access national and international trade markets and support regional economic development.

Regionally promote the maintenance, improvement and development of transportation facilities including; public transit, highways, airports, riverports, and rail lines, that will enhance the transportation of people, goods and services. Support the development and operation of the region's riverports and riverport authorities.

ACTION PLAN

WORKFORCE

- STRENGTHEN THE ALIGNMENT OF EMPLOYMENT TRAINING AND EDUCATION PROGRAMS WHILE PROMOTING ECONOMIC GROWTH.
- COLLABORATE WITH FEDERAL, STATE AND REGIONAL
 WORKFORCE ORGANIZATIONS TO ENSURE THAT LOCAL
 COMMUNITIES ARE BUILDING A SKILLED WORKFORCE.
- PROMOTE WEST KENTUCKY'S TARGETED INDUSTRIES
 AND HIGH-DEMAND OCCUPATIONS TO JOB SEEKERS.
 PROVIDE JOB SEARCH AND TRAINING ASSISTANCE.

HOUSING

- COLLABORATE WITH KENTUCKY HOUSING CORPORATION, HUD, USDA, STAKEHOLDERS AND LOCAL GOVERNMENTS TO DEVELOP HOUSING PLANS FOR COMMUNITIES.
- WORK WITH OUR PARTNERS TO HELP ADMINISTRATE
 TO INCREASE SINGLE FAMILY, MULTI-FAMILY
 HOUSING DEVELOPMENT WITHIN THE REGION.
- ANALYZE THE HOUSING NEEDS POST 2021 TORNADOES THROUGH PARTNERSHIPS WITH LOCAL OFFICIALS, KHC, HOUSING AUTHORITIES AND OTHER STAKEHOLDERS.

TRANSPORTATION

- ADVOCATE FOR FEDERAL, STATE AND PRIVATE MULTI-MODAL NETWORK INVESTMENTS INTO ROAD, RIVER, RAIL & AIR TRANSPORTATION PROJECTS FOR COMMUNITIES.
- SUPPORT THE INCREASED INVESTMENT BY THE KENTUCKY TRANSPORTATION CABINET & GENERAL ASSEMBLY FOR RIVERPORT, RAIL & AIR PROJECTS.
- SUPPORT LOCAL GOVERNMENTS IN IMPROVING INTERMODAL CONNECTIONS BETWEEN RAIL, AIR, HIGHWAY AND RIVER SYSTEMS.

EVALUATION FRAMEWORK

WORKFORCE	RESPONSIBLE ENTITY	TIMEFRAME	STATUS
Promote & assist in training individuals throughout the region to obtain suitable employment.	PADD, WKY Workforce Board, Municipalities	ongoing	in-progress
Acheive at least 80% employment among adults participating in and receiving WIOA co-enrollment & training services.	PADD, WKY Workforce board, Program partners	1-3 YEARS	in-progress
Help dislocated workers acheive at least 90% employment rate after receiving WIOA co-enrollment & training services.	PADD, WKY Workforce Board, Program partners	1-3 YEARS	in-progress
HOUSING	RESPONSIBLE ENTITY	TIMEFRAME	STATUS
Structure housing development plans for counties utilizing current market conditions and future projections.	Local governments, Housing Author- ities, Program Partners, counties	1-3 YEARS	in-progress
Increase single family, multi-family used development through economic incentive and regional collaboration.	Local governments, Housing Authorities, Program Partners, counties	1-3 YEARS	in-progress
Collaborate with local officials, KHC, Housing Authorities, etc. to address concerns for displaced families post-2021 tornadoes.	PADD, Municipalities, Housing Authorities, Program Partners, counties	1-3 YEARS	in-progress
TRANSPORTATION	RESPONSIBLE ENTITY	TIMEFRAME	STATUS
Advocate for federal, state, and private investments into transportation priorities (including rail and riverport).	PADD, KYTC, Municipalities	ongoing	in-progress
Support increased investment by KYTC/General Assembly for riverport and rail projects.	PADD, KYTC, Municipalities	ongoing	in-progress
Improve intermodal connections between rail, air, highway, and river systems.	PADD, KYTC, Municipalities	ongoing	in-progress

ECONOMIC RESILIENCE

PLANNING FOR AND IMPLEMENTING RESILIENCE:

The Purchase Area Development District will continue comprehensive planning efforts throughout the region to improve the economic diversity and resilience of all its communities and addressing all economic challenges and deficiencies. This includes promoting programs to develop and grow the workforce, increasing broadband availability, increase the supply of affordable housing and improve multi-modal transportation infrastructure to support a diverse and resilient economic landscape.

ESTABLISHING INFORMATION NETWORKS:

Communities within the region work closely to plan and mitigate disruptions within the economy due to natural disasters or changes within economic environment. The region will continue to establish and improve the communication network between community leaders and their local regional emergency managers to address the risks identified in the Jackson Purchase Region Hazard Mitigation Plan (HMP) and Purchase Disaster Resiliency Plan (DRP) which includes helping businesses with preparedness efforts and post-disruption recovery.

OPPORTUNITY ZONES

Opportunity Zones, created under the 2017 Tax Cuts and Jobs Act, are a federal economic development tool focused on improving the outcomes of communities across the country, especially in areas that have suffered from disinvestment over many years. Opportunity Zones are designated low-income census tracts where tax incentives are available to groups or individuals who invest in an Opportunity Fund (i.e., an investment vehicle for injecting money in an Opportunity Zone) and hold their capital gains in Opportunity Zone-related assets or property.



Source: statsamerica.org/opportunity/map.asp

ZONES PER COUNTY

BALLARD COUNTY:

CENSUS TRACT 9502.00 | BARLOW, KY | POPULATION 1,143 | 62 SQ MI | POVERTY RATE 16.2% LABOR FORCE 583 | LABOR FORCE PART. RATE 61.4% | UNEMPLOYMENT RATE 2.7%

CENSUS TRACT 9503.00 | WICKLIFFE, KY | POPULATION 2,657 | 68 SQ MI | POVERTY RATE 24.6% LABOR FORCE 977 | LABOR FORCE PART. RATE 45.8% | UNEMPLOYMENT RATE 5.9%

ARLISLE COUNTY

CENSUS TRACT 9602.00 | BARDWELL, KY | POPULATION 1,749 | 79 SQ MI | POVERTY RATE 20.5% LABOR FORCE 501 | LABOR FORCE PART. RATE 35.0% | UNEMPLOYMENT RATE 8.4%

CALLOWAY COUNTY:

CENSUS TRACT 0104.00 | MURRAY, KY | POPULATION 2,779 | 11 SQ MI | POVERTY RATE 38.6% LABOR FORCE 1,032 | LABOR FORCE PART. RATE 47.8% | UNEMPLOYMENT RATE 8.0%

CARLISLE COUNTY:

BNU OUTLET | BARDWELL | \$35,710

CALLOWAY COUNTY:

GRANOLA GIRLS | MURRAY | \$92.750

FULTON COUNTY:

of the region.

CENSUS TRACT 9601.00 | FULTON, KY | POPULATION 3,410 | 85 SQ MI | POVERTY RATE 30.5% LABOR FORCE 1,296 | LABOR FORCE PART. RATE 50.3% | UNEMPLOYMENT RATE 3.5%

Over the last five years local governments in partnership with the Purchase Area Development District have made concerted efforts to invest in opportunity zones throughout the region. The region has funded six loans totaling \$330,960.

In the upcoming years the region will continue to focus on and invest in it's opportunity zones to help its citizens and local businesses to acheive greater economic stability in every part

GRAVES COUNTY:

CENSUS TRACT 0201.00 | MAYFIELD, KY | POPULATION 4,039 | 13 SQ MI | POVERTY RATE 28.2% LABOR FORCE 1,675 | LABOR FORCE PART. RATE 54.3% | UNEMPLOYMENT RATE 4.2%

MCCRACKEN COUNTY:

CENSUS TRACT 0304.00 | PADUCAH, KY | POPULATION 1,275 | 2 SQ MI | POVERTY RATE 19.7% LABOR FORCE 569 | LABOR FORCE PART. RATE 55.6% | UNEMPLOYMENT RATE 1.9%

CENSUS TRACT 0303.00 | PADUCAH, KY | POPULATION 1,527 | 1 S0 MI | POVERTY RATE 36.8% LABOR FORCE 420 | LABOR FORCE PART. RATE 28.7% | UNEMPLOYMENT RATE 0.7%

GRAVES COUNTY:

WEST KENTUCKY MOVING COMPANY, LLC. | MAYFIELD | \$127,500 STEAM WRIGHT | MAYFIELD | \$25,000

OPPORTUNITY ZONE PROJECTS

MCCRACKEN COUNTY:

L&J DEVELOPMENT | PADUCAH | \$25,000

REGIONAL ACTIVE/PENDING PROJECTS

PROJECTS	PROGRAM	AMOUNT	STATUS
PURCHASE AREA STRATEGIC PLANNING-HOUSING	KHC	\$25,000.00	PENDING
PURCHASE AREA REG HAZARD MITIGATION PLAN	HMA	\$111,081.00	AWARDED
HOME UPLIFT - AFFORDABLE HOUSING PROGRAM	OTHER	\$400,000.00	COMPLETE
SAFE STREETS	SS4A	\$250,000.00	AWARDED
DELTA HEALTH CARE SERVICES GRANT PROGRAM	USDA	\$1,000,000.00	AWARDED
BRIC	BRIC	\$16,120.00	COMPLETE
TECHNICAL ASST. FOR SMALL BUS. OWNERS	OTHER	\$9,523.00	AWARDED
DRA-LDD PROGRAM	DRA	\$64,682.00	AWARDED

9



BALLARD COUNTY

Founded on the confluence of the Ohio and Mississippi rivers in 1842, Ballard County is the most northwestern corner of Kentucky. The county has a land area of 165,760 acres or 259 square miles. Wickliffe is the county seat. U.S. highway-routes 51, 60, and 62 bisect the county. Connecting state routes complete the major roadway network with county roads completing the farm to market network. Barkley Regional Airport is located 10 miles east of the county line and is easily accessible via US 62 and US 60.

POPULATION *** 2022 POPULATION CHANGE SINCE 2010 7.650 WHITE/CAUCASIAN 92% POPULATION TREND 8,286 8,249 BLACK/AFRICAN AMERICAN 7,728 MULTI-RACIAL 2.5% 1990 2000 2010 **2020** HISPANIC /LATINO 1.5% OTHER Source: census.gov

INCOME 🔤

PER CAPITA INCOME MEDIAN HOUSEHOLD POVERTY RATE

\$29,639

\$52,695

14.4%

Source: census.gov

HOUSING ♠

MEDIAN HOME VALUE TOTAL HOUSING UNITS MEDIAN GROSS RENT

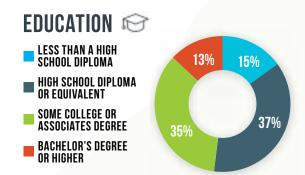
\$89,400

3,*1*13

\$709



Source: census.gov



WORKFORCE (1)
LABOR FORCE
3,489
UNEMPLOYMENT RATE
4.8%

Source: cedik.ca.uky.edu

TOP 5 INDUSTRIES

Percentage of total employment by industry.

MANUFACTURING 14%

ALL GOVERNMENT (Incl. Education)
RETAIL TRADE 6%
HEALTHCARE 4%
ADMIN. & SUPPORT 3%

COMPUTER & INTERNET USE

House Bill 320 and House Bill 382, enacted by the 2021 General Assembly. established Kentucky's Broadband Deployment Fund to assist private sector entities & governmental agencies in the cost of constructing the "last mile" of high-speed internet access to unserved & underserved households and businesses across Kentucky.

HOUSEHOLDS WITH A COMPUTER

84%

HOUSEHOLDS WITH A BROADBAND SUBSCRIPTION

78%

Source: census.g

Ballard County's primary mission is to provide its citizens a rural quality of life without sacrificing access to goods and services through partnerships and collaboration.

EIGHT CAPITALS 🚔



HEALTH AND WELLNESS INSTITUTIONS, ACCESS TO MULTIPLE FORMS OF TRAINING SERVICES, PROXIMITY TO MCCRACKEN COUNTY AND THE CITY OF PADUCAH WITHOUT LIVING THE CITY LIFE.



THE BALLARD COUNTY SCHOOL SYSTEM IS CONSIDERED A SCHOOL OF DISTINCTION, BALLARD COUNTY MEMORIAL HIGH SCHOOL ALSO INCLUDES A CAREER AND TECHNICAL CENTER FOR STUDENTS THAT WISH TO GO INTO INDUSTRIAL, BUSINESS, OR NURSING FIELDS, UNIVERSITY OF KENTUCKY EXTENSION OFFICE IN LACENTER, TIES TO MURRAY STATE UNIVERSITY THROUGH EAGLE REST PLANTATION.

SOCIAL

A STRONG NON-PROFIT SECTOR FOCUSED ON COM-MUNITY GROWTH.

CULTURAL

CHRISTIAN COMMUNITY WHERE PRAYERS ARE SAID BEFORE EVERY MEETING AND MEAL, HISTORICAL SITES SUCH AS THE WICKLIFFE MOUNDS, COMMUNITY LIBRARIES, AND LOCAL CELEBRATIONS SUCH AS THE HARVEST AND MUM FESTIVALS.

<u>NATURAL</u>



BI

HIGH-SPEED FIBER OPTIC INTERNET TO EVERY HOME IN BALLARD COUNTY, DIRECT HIGHWAY ACCESS TO EVERY CITY IN THE COUNTY, TWO DEVELOPED INDUSTRIAL PARKS, AND ESTABLISHED SMALL BUSINESSES.

POLITICAL

FISCAL COURT MEETINGS STREAMED TO FACEBOOK SO THAT ALL MAY HEAR DISCUSSIONS AND CONTRIBUTE, OPEN-DOOR POLICY TO BOTH LOCAL GOVERNMENT AND ECONOMIC DEVELOPMENT EFFORTS.

FINANCIAL

SMALL BUSINESS GRANT/LOAN OPPORTUNITIES THROUGH THE BALLARD IDA, NON-PROFIT PROJECT FUNDING AP-PLICATIONS THROUGH THE FISCAL COURT, AND REGIONAL COMMUNITY LENDING INSTITUTIONS.

ESSENTIAL PROJECT GOALS



DEVELOPMENT





HOUSING ANALYSIS

& IMPROVEMENT





IMPROVEMENTS





PENDING





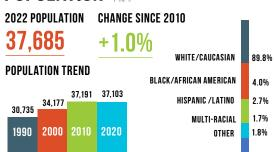




CALLOWAY COUNTY

Calloway County, established in 1822 consists of 386 square miles and is located along Kentucky Lake. It encompasses two incorporated cities, Murray and Hazel, with Murray being the county seat. Calloway County is home to Murray State University, the region's leading public university. It also encompasses other community features such as award-winning school systems, excellent health care, and a diverse economic profile. Rand McNally recognized it as the number one retirement community in 1989 and USA Today named Murray as the "Friendliest Small Town" in 2012.

POPULATION ***



Source: census.gov

INCOME 🖾

PER CAPITA INCOME MEDIAN HOUSEHOLD POVERTY RATE

\$25,278

\$44,534

<u>16.8%</u>

Source: census.go

HOUSING ♠



EDUCATION LESS THAN A HIGH SCHOOL DIPLOMA HIGH SCHOOL DIPLOMA OR EQUIVALENT SOME COLLEGE OR ASSOCIATES DEGREE BACHELOR'S DEGREE OR HIGHER

WORKFORCE @

Source: cedik.ca.ukv.edu

17,426

UNEMPLOYMENT RATE 4.0%

Source: kystats.ky.gov

CE 🚌 TOP 5 INDUSTRIES

Percentage of total employment by RCE

ALL GOVERNMENT (Incl. Education)

MANUFACTURING 14%

RETAIL TRADE 11%

ACCOMODATION & FOOD SRV. 10

HEALTHCARE SERVICES 4

COMPUTER & INTERNET USE

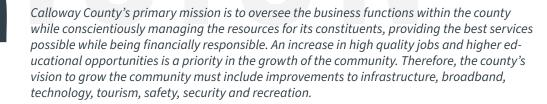
House Bill 320 and House Bill 382, enacted by the 2021 General Assembly. established Kentucky's Broadband Deployment Fund to assist private sector entities & governmental agencies in the cost of constructing the "last mile" of high-speed internet access to unserved & underserved households and businesses across Kentucky.

HOUSEHOLDS WITH A COMPUTER

HOUSEHOLDS WITH A
BROADBAND SUBSCRIPTION

83%

Source: census.g



EIGHT CAPITALS



INDIVIDUAL

THE CALLOWAY COUNTY COMMUNITY POSSESSES GREAT INTELLECTUAL CAPACITY WITH A STRONG WORK ETHIC, HOSPITALITY, AND FAMILY VALUES.



INTELLECTUAL

CALLOWAY COUNTY IS HOME TO THE REGIONS PRIMARY LEARNING INSTITUTION, MURRAY STATE UNIVERSITY. THE COUNTY IS A PLACE OF INNOVATION, TECHNOLOGY AND ENTREPRENEURSHIP CONTINUING TO GROW AND DEVELOP FOR THE FUTURE.



SOCIAL

THE COMMUNITY HAS BEEN NATIONALLY RECOGNIZED FOR ITS FRIENDLINESS. BEING HOME TO A COLLEGE TOWN AND ITS LOCATION ON KENTUCKY LAKE ALLOWS FOR UNIQUE RECREATIONAL OPPORTUNITIES FOR THE COMMUNITY AND THE REGION AS A WHOLE.



CULTURAL

CALLOWAY COUNTY EMBRACES CULTURAL DIVERSITY AND HOSPITALITY WHILE PROMOTING A HEALTHY COMMUNITY. THE COUNTY IS MADE UP OF GREAT ORGANIZATIONS, CHURCHES AND NON-PROFITS WHICH PROMOTE AN ENVIRONMENT OF SAFETY, SECURITY AND STRONG COMMUNITY VALUES.



NATURAL

LOCATED ON KENTUCKY LAKE, CALLOWAY COUNTY POSSESSES A GREAT AMOUNT OF NATURAL RESOURCES WHICH INCLUDES LARGE AREAS OF FARMLAND, FORESTRY AND ACCESS TO WATERWAYS. ALL OF WHICH CAN BE UTILIZED FOR THE INDUSTRIAL AND RECREATIONAL BENEFIT OF THE COMMUNITY.



BUILT

CALLOWAY COUNTY HAS AND CONTINUES TO MAKE EFFORTS TO IMPROVE ITS INFRASTRUCTURE WHICH INCLUDES COMMUNITY BUILDINGS, WATER SYSTEMS, ROADS, BROADBAND, INDUSTRIAL PARKS, AND OTHER INFRASTRUCTURE TO PROVIDE THE OPPORTUNITY FOR CONTINUED GROWTH AND COMMUNITY SUPPORT FOR ITS CONSTITUENTS.



POLITICAL

CALLOWAY COUNTY HAS STRONG COMMUNITY LEAD-ERS WHO SHARE THE SAME VISION AND GOALS. ALL LEADERS ARE ABLE TO COME TOGETHER AS ONE FOR THE BETTERMENT OF THE COUNTY AND COMMUNITIES INVOLVED.



FINANCIAL

CALLOWAY COUNTY IS PROUD OF ITS ECONOMIC STA-BILITY. THE COUNTY POSSESSES SEVERAL PROFITABLE INDUSTRIES, ENTERPRISES AND HAS A NUMEROUS AMOUNT OF LOCAL FINANCIAL INSTITUTIONS THAT CALL CALLOWAY COUNTY HOME.





IMPROVEMENTS





















DEVELOPMENT



PROJECTS	PROGRAM	AMOUNT	STATUS
CALLOWAY CO. MURRAY ART GUILD PROJECT	CDBG/GRANT	\$900,000.00	AWARDED
CITY OF MURRAY PICKLEBALL COURTS	LWCF	\$250,000.00	PENDING
ADULT TRAINING CENTER	DRA/GRANT	\$600,000.00	PENDING
WEAKS CENTER PROJECT	CDBG	\$750,000,00	PENDING







COUNTY OVERVIEW **CARLISLE COUNTY**

Established in 1886 the County seat is Bardwell, KY, which is known historically as a premier railroad station. The city of Arlington is located in southern Carlisle County which boasts of a rich agricultural community. Milburn & Cunningham are non-incorporated communities with Cunningham being the county's largest employer and shortest drive time to neighbor, McCracken County/Paducah. Located atop river bluffs with incredible water views of the Mississippi River and the Confluence Carlisle County possesses strategic garicultural strengths and family-friendly communities.

POPULATION M 2022 POPULATION CHANGE SINCE 2010 4.720 POPULATION TREND WHITE/CAUCASIAN 93.0% 5,238 <u>5,351</u> 4,826 4,791 BLACK/AFRICAN AMERICAN 1.5% HISPANIC /LATINO 2.2% MULTI-RACIAL 2.3% OTHER 1.0%

INCOME 🐷

PER CAPITA INCOME MEDIAN HOUSEHOLD POVERTY RATE

S26.414

S42.386

15.6%

Source: census.gov

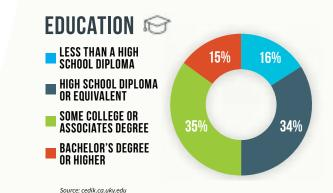
HOUSING 🏠

MEDIAN HOME VALUE TOTAL HOUSING UNITS MEDIAN GROSS RENT

2,312

\$689





WORKFORCE ##

LABOR FORCE 2.263

UNEMPLOYMENT RATE **3.7**%

Source: kvstats.kv.aov

TOP 5 INDUSTRIES

MANUFACTURING 18% **ALL GOVERNMENT** 9% RETAIL TRADE HEALTHCARE & SOCIAL ASSIST. 5%

CONSTRUCTION



House Bill 320 and House Bill 382, enacted by the 2021 General Assembly. established Kentucky's Broadband Deployment Fund to assist private sector entities & governmental agencies in the cost of constructing the "last mile" of high-speed internet access to unserved & underserved households and businesses across Kentucky.

HOUSEHOLDS WITH A COMPUTER 89%

HOUSEHOLDS WITH A **BROADBAND SUBSCRIPTION**

Source: census.aov



Carlisle County's prime strategic business location is surrounded by a natural paradise paired with an easy drive to diverse populations. Access to a strong workforce, infrastructure, and logistical hubs-paired with a low barrier entry into business gives us many strategic advantages. Our objective is the maximize opportunity within our County while supporting our local residents and local businesses. We strive to attract new businesses and industries as well as improve broadband within the area and maximize resources in regards to leisure, recreation and agriculture.

EIGHT CAPITALS



INDIVIDUAL

CARLISLE COUNTY IS A CERTIFIED WORK READY COM-MUNITY AND STRIVES TO ENCOURAGE ALL INDIVID-UALS TO REACH THEIR POTENTIAL. KEY POINTS TO A WORK READY COMMUNITY IS IDENTIFYING THE GAPS AND CARRYING OUT STRATEGIES TO ACHIEVE A MORE KNOWLEDGEABLE. TRAINED WORKFORCE.



INTELLECTUAL

CARLISLE COUNTY IS AN INNOVATIVE AND GROWTH READY COMMUNITY, WHICH HAS LONG BEEN HOME TO STRONG MORALS. HARD WORKERS AND RENOWNED VISIONARIES.



SOCIAL

CARLISLE COUNTY IS HOME TO EXTREME ATV TRAILS AND CAMPING. IN ADDITION TO BEING A DESTINATION FOR HUNTING AND FISHING, MAKING CARLISLE COUNTY EVERY OUTDOOR SPORTSMAN'S DREAM. WITH 252 ACRES OF TRAILS AND ROUGHLY 23 MILES OF RIDING TRAILS, CARLISLE COUNTY IS A PRIME TOURISM LO-CATION. WITH OUR NEIGHBORING COUNTIES HAVING COLUMBUS BELMONT STATE PARK AND WICKLIFFE MOUNDS STATE HISTORIC SITE.



CULTURAL

42% OF THE UNITED STATES POPULATION IS LOCATED WITHIN 600 MILES OF CARLISLE COUNTY, OUR PRIME STRATEGIC BUSINESS LOCATION IS SURROUNDED BY A NATURAL PARADISE PAIRED WITH AN EASY DRIVE TO DIVERSE POPULATIONS.



NATURAL

CARLISLE COUNTY IS LOCATED ON THE TIP OF FOUR STATES. (KY. MO. IL. TN) ALONG WITH CLOSE PROXIM-ITY OF THE CONFLUENCE OF THE MISSISSIPPI AND OHIO RIVERS-ALL CONNECTED BY A NETWORK OF HIGHWAYS AND INTERSTATES. THE COUNTY HAS A LAND AREA OF 199 SQUARE MILES ON MOSTLY FLAT LAND WITH AN ABUNDANCE OF FRESH WATER AND STREAMS THAT DRAIN INTO THE MISSISSIPPI RIVER. MOST OF THE AREA IS FARMLAND, GROWING CROPS AND TOBACCO.



BUILT

CARLISLE COUNTY HAS ALWAYS BEEN AN IMPORTANT BUSINESS LOCATION THROUGHOUT HISTORY. WITH CARLISLE COUNTY BEING LOCATED ON THE MISSISSIPPI RIVER. CN RAILWAY AND 30 MILES FROM INTERSTATE AND THE AIRPORT. IT PROVES THAT TRANSPORTATION BY AIR. FREIGHT. WATER AND ROAD ARE ALL EASILY ACCOMMODATED IN THIS LOGISTICAL HAVEN.



POLITICAL

CARLISLE COUNTY HAS STRONG COMMUNITY LEADERS WHO SHARE THE SAME GOALS AND OBJECTIVES. ALL LEADERS ARE ABLE TO COME TOGETHER AS ONE FOR THE BETTERMENT OF THIS UNIQUE COUNTY.



FINANCIAL

CARLISLE COUNTY SHOWS A LOW COST OF LIVING WITH HIGH POTENTIAL FOR GROWTH AND DEVELOPMENT. WE HAVE A LOW BARRIER OF ENTRY FOR BUSINESS, NEW CONSTRUCTION. AS WELL AS LOWER PERSONAL EX-

ESSENTIAL PROJECT GOALS



ROAD

IMPROVEMENTS

2

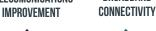
3 INDUSTRIAL/COUNTY

DEVELOPMENT











ACTIVE / DENDING DROIFCTS

SEWER INFRASTRUCTURE

ACTIVE/ PENDING PROJECTS			
PROJECTS	PROGRAM	AMOUNT	STATUS
MILBURN WATER DISTRICT AC LINE REHAB	CWSRF	\$174,816.00	AWARDED
MILBURN WATER DISTRICT AC LINE REHAB	CWSRF	\$293,154.00	AWARDED
CARLISLE COUNTY FAIRGRONDS LEVEE POND	LWCF	\$150,000.00	AWARDED
CITY OF ARLINGTON SEWER UPGRADES	CDBG/GRANT	\$1,401,495.00	PENDING
BARDWELL HOUSING	CDBG	\$1,000,000.00	PENDING
ARRLINGTON SEWER SYSTEM REPAIR	WWATERS	\$974,330.00	PENDING



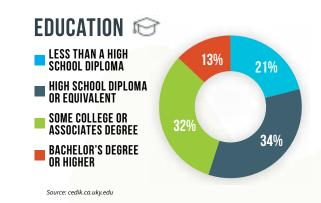




COUNTY OVERVIEW **FULTON COUNTY**

Fulton County is the westernmost county in the Commonwealth of Kentucky, with the Mississippi River forming its western boundary and much of its identity. The county was named after Robert Fulton, the inventor of the steamboat, and the Hickman-Fulton County Riverport serves as the only public port on the east side of the Mississippi River in Kentucky. The City of Fulton is located on the Canadian National Railroad mainline and the future I-69 corridor. The county has a land area of 208.95 square miles, an average of 37.1 people per square mile. Fulton County has the two incorporated cities of Hickman, which is the County seat, and Fulton.

POPULATION 2022 POPULATION CHANGE SINCE 2010 6.382 **-0.05**% WHITE/CAUCASIAN POPULATION TREND 69.9% 8,271 7,752 BLACK/AFRICAN AMERICAN 24.5% 6,515 6,512 INCOME TO THE TOTAL TOTA PER CAPITA INCOME MEDIAN HOUSEHOLD POVERTY RATE \$18,607 S33.567 **23.4**% Source: statsamerica.org (EDA) HOUSING A MEDIAN HOME VALUE TOTAL HOUSING UNITS MEDIAN GROSS RENT 3.167 \$66.800 **\$563** OWNER/RENTER 32.1% OCCUPIED HOUSING OWNER-OCCUPIED HOUSING 67.9% RENTER-OCCUPIED HOUSING



WORKFORCE ## LABOR FORCE

2.116 UNEMPLOYMENT RATE

4.5%

Source: kvstats.kv.aov

TOP 5 INDUSTRIES

24% **ALL GOVERNMENT** 23% RETAIL TRADE 9% MANUFACTURING

ACCOMMODATION & FOOD SRV.

HEALTHCARE & SOCIAL ASSIS.

COMPUTER & INTERNET USE

House Bill 320 and House Bill 382, enacted by the 2021 General Assembly. established Kentucky's Broadband Deployment Fund to assist private sector entities & governmental agencies in the cost of constructing the "last mile" of high-speed internet access to unserved & underserved households and businesses across Kentucky.

HOUSEHOLDS WITH A COMPUTER

85%

HOUSEHOLDS WITH A BROADBAND SUBSCRIPTION

Source: census.gov



Fulton County's primary objective is to improve the quality of life for all its citizens through community development and economic growth. Our growth strategies include improving multi-modal assets for industrial sites and the Hickman-Fulton County Riverport as well as enhancing utility infrastructure (including broadband), workforce training, and tourism assets throughout the county.

EIGHT CAPITALS 🚖



INDIVIDUAL

FULTON COUNTIANS ADHERE TO A SOUTHERN CHARM KNOWN FOR ITS WORK ETHIC. FRIENDLINESS. CHARI-TABILITY. AND ENTREPRENEURSHIP.



INTELLECTUAL

FULTON COUNTY BENEFITS FROM CLOSE PROXIMITY TO TWO EXCEPTIONAL REGIONAL UNIVERSITIES AND A NATIONALLY-RECOGNIZED COMMUNITY AND TECH-NICAL COLLEGE. AS A RESULT. OUR MANUFACTURING AND AGRICULTURAL ENTERPRISES ARE SURPRISINGLY HIGH-TECH AND INNOVATIVE.



SOCIAL

SMALL COMMUNITIES THRIVE ON RELATIONAL TRANSACTIONS. FULTON COUNTY IS POPULATED WITH COMMUNITY AND BUSINESS LEADERS WHO ARE ALSO NEIGHBORS AND WORK TOGETHER IN A NEIGHBORLY FASHION TO GET THINGS DONE.



CULTURAL

FULTON COUNTY HAS A RICH HISTORICAL. AGRICUL-TURAL. AND TRANSPORTATION-RELATED IDENTITY. THOSE ROOTS CONTINUE TO INFORM OUR TRADI-TIONAL FAMILY VALUES, A GIFT OF HOSPITALITY, AND A UNIQUE SENSE OF PLACE. ONE OF THE COUNTY'S BIGGEST EVENTS IS THE INTERNATIONAL BANANA FESTIVAL, HOSTED BY THE CITY OF FULTON IN EARLY



NATURAL

FULTON COUNTY BOASTS EXCEPTIONAL NATURAL BEAUTY AND SCENIC BYWAYS AFFORDED BY THE MIGHTY MISSISSIPPI RIVER AND THE ADJOINING NA-TIONAL GREAT RIVER ROAD. OPPORTUNITIES FOR HUNT-ING. FISHING. CAMPING. BOATING. HIKING AND OTHER HEALTH-PROMOTING OUTDOOR ACTIVITIES ARE UNPAR-ALLELED IN OUR COUNTY.



BUILT

EXCEPTIONAL MULTI-MODAL ASSETS ARE LOCATED IN FULTON COUNTY INCLUDING A MISSISSIPPI RIVER PORT, CLASS 1 RAIL, AND THE FUTURE I-69 CORRIDOR. ELECTRIC RATES LOWER THAN 70 PERCENT OF THE COUNTRY, ABUNDANT NATURAL GAS, AND MULTIPLE AQUIFERS CAPABLE OF YIELDING LARGE AMOUNTS OF GOOD-OUALITY WATER. THE ISO FIRE RATING IN THE CITY OF FULTON IS 3. OUTSTANDING FOR A CLASS 5 CITY.



POLITICAL

FULTON COUNTY IS INCLUDED IN A USDA-LEAD PILOT PROGRAM, RURAL PARTNERS NETWORK, EMPLOYING AN ALL-OF-GOVERNMENT APPROACH TO SOLVING PROBLEMS IN RURAL AMERICA. THE CATALYST FOR THAT DISTINCTION IS A DEMONSTRATED WORKING RE-LATIONSHIP AMONG CITY, COUNTY, INDUSTRY, AND ECO-NOMIC DEVELOPMENT LEADERS IN OUR COUNTY.



FINANCIAL

FULTON COUNTY IS GROWING ITS WAY OUT ECONOMIC CHALLENGES THROUGH THE EFFORTS OF LOCAL COM-MUNITY-MINDED ENTREPRENEURS AND STRATEGIES DESIGNED TO ADDRESS HOUSING SHORTAGES. WORK-FORCE DEVELOPMENT. INFRASTRUCTURE ENHANCE-MENTS. AND MARKETING TOURISM ASSETS.

ESSENTIAL PROJECT GOALS



MULTI-MODAL ASSETS

IMPROVEMENTS

ENHANCING UTILITIES INFRASTRUCTURE



WORKFORCE DEVELOPMENT











PROJECTS	PROGRAM	AMOUNT	STATUS
FULTON COUNTY INDUSTRIAL PARK	DRA	\$1,008,000.00	AWARDED
FULTON CO GIBSON BUILDING COM CTR	CDBG	\$733,550.00	COMPLETE
HICKMAN-FULTON CO RIVP AUTH	GRANT	\$823,969.72	AWARDED
FULTON CO. NEW FAMILY HOUSING	CDBG	\$2,000,000.00	AWARDED
CITY OF HICKMAN STRATEGIC PLANNING GRANT	DRA	\$25,000.00	AWARDED
CITY OF HICKMAN CLEAR WELL	DRA	\$400,000.00	PENDING
HICKMAN WATER TREATMENT PLANT	DRA	\$3,00,000.00	PENDING





COUNTY OVERVIEW **GRAVES COUNTY**

Graves County is located in the center of the Jackson Purchase Region. As one of Kentucky's largest counties boasting 557 square miles, it is easily accessible by the intersection of I-69, State KY-80, and US-45 in the region. Graves County is a top-producing agricultural county but has deep roots in manufacturing and is home to the world-renowned centrifugal air compressor industry.

POPULATION *** 2022 POPULATION CHANGE SINCE 2010 36.412 -0.05% WHITE/CAUCASIAN 86% POPULATION TREND 37,028 37,121 36,649 BLACK/AFRICAN AMERICAN HISPANIC /LATINO 33,550 2000 2010 2020 MULTI-RACIAL

INCOME 🐷

PER CAPITA INCOME MEDIAN HOUSEHOLD POVERTY RATE

S26.615

Source: statsamerica.org (EDA)

HOUSING A

MEDIAN HOME VALUE TOTAL HOUSING UNITS MEDIAN GROSS RENT 16.537

\$115.900

OWNER/RENTER

OCCUPIED HOUSING

\$648

26.7% 73.3%

OWNER-OCCUPIED HOUSING RENTER-OCCUPIED HOUSING

EDUCATION R



HIGH SCHOOL DIPLOMA OR EQUIVALENT SOME COLLEGE OR ASSOCIATES DEGREE

BACHELOR'S DEGREE OR HIGHER

Source: cedik.ca.uky.edu

WORKFORCE 🕾 LABOR FORCE

15.602

UNEMPLOYMENT RATE 4.5%

Source: kystats.ky.gov

TOP 5 INDUSTRIES

MANUFACTURING 13% ALL GOVERNMENT

9% RETAIL TRADE 8% HEALTHCARE & SOCIAL ASSIS.

ACCOMMODATION & FOOD SRV. 7%

COMPUTER & INTERNET USE

House Bill 320 and House Bill 382, enacted by the 2021 General Assembly. established Kentucky's Broadband Deployment Fund to assist private sector entities & governmental agencies in the cost of constructing the "last mile" of high-speed internet access to unserved & underserved households and businesses across Kentucky.

HOUSEHOLDS WITH A COMPUTER 87%

HOUSEHOLDS WITH A BROADBAND SUBSCRIPTION



EIGHT CAPITALS



OVER THE PAST TWO DECADES. THE COMMUNITY HAS EXPERIENCED THE LOSS OF MAJOR EMPLOY-ERS. A PANDEMIC. AND AN F4 TORNADO. AND YET STILL ENDURES TO BE A RESILIENT COMMUNITY.



SPIN-OFF BUSINESSES AND ENTREPRENEURIAL IN-DUSTRIES HAVE GROWN FROM THE AREA TO SPUR INNOVATION THROUGHOUT THE BUSINESS BASE OF **GRAVES COUNTY WITH AN INTERNATIONAL REACH**

SOCIAL

MAYFIELD & GRAVES COUNTY BENEFITS FROM MULTIPLE CIVIC ORGANIZATIONS, NON-PROFIT **GROUPS AND AREA CHURCHES WHO PLAY A VITAL** ROLE IN COMMUNITY NETWORKS.

CULTURAL

OVER THE PAST THREE DECADES, MAYFIELD & GRAVES COUNTY HAS BECOME A MULTICULTUR-AL COMMUNITY WITH OVER FIFTEEN DIFFERENT COUNTRIES REPRESENTED IN THE SCHOOL SYS-TEM AND CULTURAL CELEBRATIONS.

MAYFIELD-GRAVES COUNTY HAS HISTORICALLY BEEN A POLITICAL PLAYER IN THE COMMONWEALTH OF KEN-TUCKY THANKS TO THE FANCY FARM PICNIC. HELD

FINANCIAL

LOCAL FINANCIAL INSTITUTIONS. STATE AND NATIONAL AGENCIES MAKE UP THE FABRIC OF MONETARY RE-SOURCES IN MAYFIELD GRAVES COUNTY.

ESSENTIAL PROJECT GOALS





INFRASTRUCTURE

WORKFORCE

DEVELOPMENT

4 INDUSTRIAL

DEVELOPMENT

6

EXTENSION

ACTIVE/PENDING PROJECTS

RECOVERY

AOTIVE/ LENDING LIGOLOTS					
PROJECTS	PROGRAM	AMOUNT	STATUS		
MAYFIELD REBUILDS MAKERS SPACE	EDA/REDCROSS/GRANT	\$3,698,103.00	AWARDED		
INFRASTRUCTURE - WATER RETENTION	CDBG-DR	\$3,149,325.00	AWARDED		
INFRASTRUCTURE - BOX CULVERT	CDBG-DR	\$3,162,810.00	AWARDED		
OWNER OCCUPIED HOUSING	CDBG-DR	\$6,000,000.00	AWARDED		
GRAVES CO. HEALTH DEPT. RENOVATION	CDBG	\$1,687,500.00	PENDING		
MEWS/WNGO	DRA	\$3,000,000.00	PENDING		
MULTI-FAMILY HOUSING	CDBG-DR	\$10,700,000.00	AWARDED		



















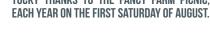


























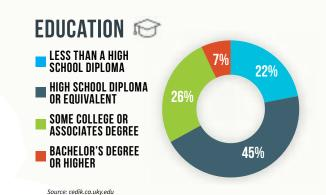




Formed in 1821, Hickman County is one of four Mississippi River counties in the Jackson Purchase region and consists of 244 square miles. Located on the banks of the Mississippi in Hickman County is Columbus-Belmont State Park, the site of a Confederate fortification built during the American Civil War. The park, a popular tourism destination, commemorates military actions that took place in both Columbus, Kentucky and Belmont, Missouri across the river.

Hickman County has rich natural resources promoting recreational activities and robust agriculture production.

POPULATION M 2022 POPULATION CHANGE SINCE 2010 4.422 **-2.15**% POPULATION TREND WHITE/CAUCASIAN 85.0% 5,566_{__ 5,262} BLACK/AFRICAN AMERICAN 4,521 4,424 HISPANIC /LATINO 2.2% 1990 2000 2010 2020 MULTI-RACIAL 2.0% OTHER 1.4% INCOME 🔯 PER CAPITA INCOME MEDIAN HOUSEHOLD POVERTY RATE **18.6**% Source: statsamerica.org (EDA) HOUSING 🏠 MEDIAN HOME VALUE TOTAL HOUSING UNITS MEDIAN GROSS RENT \$85,600 OWNER/RENTER OCCUPIED HOUSING 78.4% OWNER-OCCUPIED HOUSING RENTER-OCCUPIED HOUSING



WORKFORCE LABOR FORCE 1.658 UNEMPLOYMENT RATE

4.3%

TOP 5 INDUSTRIES

ALL GOVERNMENT 15% 10% HEALTHCARE & SOCIAL ASSIS. **6**% AGRICULTURE, FORESTRY, ETC. **4**% RETAIL TRADE **2**% CONSTRUCTION

COMPUTER & INTERNET USE

House Bill 320 and House Bill 382, enacted by the 2021 General Assembly. established Kentucky's Broadband Deployment Fund to assist private sector entities & governmental agencies in the cost of constructing the "last mile" of high-speed internet access to unserved & underserved households and businesses across Kentucky.

HOUSEHOLDS WITH A COMPUTER 820/0

HOUSEHOLDS WITH A BROADBAND SUBSCRIPTION

Source: census.aov

Source: kystats.ky.gov



The county's primary objective is to improve the quality of life for all its citizens through community development and economic growth. Our growth strategies include universal access to reliable broadband, commercial and industrial expansion, and developing and marketing our unique recreational and tourism assets.

EIGHT CAPITALS 🖮



INDIVIDUAL

HICKMAN COUNTIANS ARE KNOWN FOR THEIR TRADITIONAL VALUES, HOSPITALITY, AND HARD WORK, IN FACT, HICKMAN COUNTY IS A CERTIFIED WORK READY COMMUNITY.



INTELLECTUAL

HICKMAN COUNTY BENEFITS FROM CLOSE PROX-IMITY TO TWO EXCEPTIONAL REGIONAL UNIVERSI-TIES AND A NATIONALLY-RECOGNIZED COMMUNITY AND TECHNICAL COLLEGE. THE AWARD-WINNING FALCON ACADEMY, FORMED IN 2009, HAS BECOME THE MODEL FOR THE COMMONWEALTH OF KEN-TUCKY'S DUAL CREDIT PROGRAM.



SOCIAL

COMMUNITY IS IMPORTANT IN HICKMAN COUNTY. WE HAVE TO WORK TOGETHER IN SMALL TOWNS TO GET THINGS DONE AND WE VALUE GENUINE RELATIONSHIPS PRODUCED BY COMMON VALUES AND SERVING OTHERS.



CULTURAL

HICKMAN COUNTY EMBODIES A 'SWEET TEA' CUL-TURE OF SOUTHERN CHARM, SMALL TOWN FAMILY VALUES, AND HOSPITALITY.

ESSENTIAL PROJECT GOALS



BROADBAND CONNECTIVITY

INDUSTRIAL

DEVELOPMENT

3 WORKFORCE **DEVELOPMENT**

4 IMPROVING INFRASTRUCTURE



THE CITY OF CLINTON'S DOWNTOWN IS DOMINATED BY A RECENTLY-RENOVATED COURTHOUSE THAT IS LIST-ED ON THE NATIONAL REGISTER OF HISTORIC PLACES. THE POPULAR ROTARY PARK FEATURES A BEAUTIFUL FARMERS MARKETS STRUCTURE AND A LAKE THAT IS REGULARLY STOCKED WITH CATCHABLE-SIZE CATFISH. COLUMBUS-BELMONT STATE PARK ON THE BLUFFS OF THE MISSISSIPPI RIVER IS A REGIONAL HISTORICAL

THE KENTUCKY GREAT RIVER ROAD NATIONAL SCENIC

BYWAY, WHICH MEANDERS THROUGH HICKMAN COUN-

TY, MARKS THE ENTIRE WESTERN BORDER OF THE MIS-

SISSIPPI RIVER IN KENTUCKY FOR ABOUT 60 MILES. AN

ABUNDANCE OF OUTDOOR RECREATIONAL ACTIVITIES

ARE AVAILABLE ALONG THE RIVER AND MULTIPLE WA-



POLITICAL

NATURAL

HICKMAN COUNTY GOVERNMENT AND COMMUNITY LEADERS ARE UNITED IN PROVIDING COUNTY-WIDE BROADBAND COVERAGE. MAINTAINING QUALITY K-12 EDUCATION. SUPPORTING EFFECTIVE NONPROFIT ORGA-NIZATIONS AND FOSTERING ECONOMIC DEVELOPMENT



FINANCIAL

HICKMAN COUNTY IS HOME TO STRONG FINANCIAL IN-STITUTIONS. PROFITABLE INDUSTRY AND ROBUST AGRI-**CULTURE-RELATED ENTERPRISES.**





5

PROMOTING

TOURISM ASSETS

PROJECTS	PROGRAM	AMOUNT	STATUS
OAKTON/MOSCOW HOUSING REHAB PROJECT	CDBG	\$714,000.00	COMPLETED
HICKMAN COUNTY MISSION HOUSE PROJECT	CDBG	\$1,500,000.00	COMPLETED
KENTUCKY PRODUCT DEV INITIATIVE - RD 1	KPDI	\$76,564.00	AWARDED
KENTUCKY PRODUCT DEV INITIATIVE - RD 2	KPDI	\$91,000.00	AWARDED
CLINTON SEWER LIFT STATION RELOCATION	DRA CIF/GRANT	\$1,827,360.00	AWARDED
CLINTON STORMWATER MITIGATION	CBDG-DR	\$1,995,000.00	PENDING
HCIDA BUSINESS-COMMERCE CENTER	CDBG-DR	\$4,050,000.00	PENDING
COLUMBUS WATER TREATMENT PLANT	CDBG/GRANT	\$1,900,000.00	PENDING
COLUMBUS WATER SYSTEM UPGRADE	WWATERS	\$1,800,000.00	PENDING
HICKMAN COUNTY SENIOR CENTER REHAB	CDBG/GRANT	\$833,428.00	PENDING/AWA



Marshall County is located on Kentucky Lake and Tennessee River with a total land area of 340 square miles. Benton is the county seat The lake and river runs along the entire eastern border of the county which plays a big role in recration and tourism. Marshall County has a great industrial footprint. The Marshall County School District is top-ranked in the state and its residents have access to comprehensive health care at Marshall County Hospital.

POPULATION 2022 POPULATION CHANGE SINCE 2010 31.777 +0.67% POPULATION TREND WHITE/CAUCASIAN 96.0% 30,125 31,448 31,659 27,205 BLACK/AFRICAN AMERICAN 1990 2000 2010 2020

INCOME TO THE TOTAL PROPERTY OF THE PROPERTY O

COUNTY OVERVIEW

PER CAPITA INCOME MEDIAN HOUSEHOLD POVERTY RATE

\$31.061

Source: statsamerica.org (EDA)

HOUSING 🏠

MEDIAN HOME VALUE TOTAL HOUSING UNITS MEDIAN GROSS RENT

\$135.500

16,560



EDUCATION R LESS THAN A HIGH SCHOOL DIPLOMA HIGH SCHOOL DIPLOMA OR EQUIVALENT SOME COLLEGE OR ASSOCIATES DEGREE BACHELOR'S DEGREE OR HIGHER

WORKFORCE

Source: cedik.ca.ukv.edu

LABOR FORCE 14,588

UNEMPLOYMENT RATE

4.1%

Source: kystats.ky.gov

TOP 5 INDUSTRIES

MANUFACTURING **16**% 12% ALL GOVERNMENT RETAIL TRADE 11% ACCOMMODATION & FOOD SERV. 8% 8%

COMPUTER & INTERNET USE

House Bill 320 and House Bill 382, enacted by the 2021 General Assembly. established Kentucky's Broadband Deployment Fund to assist private sector entities & governmental agencies in the cost of constructing the "last mile" of high-speed internet access to unserved & underserved households and businesses across Kentucky.

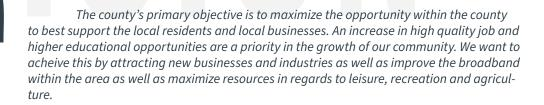
CONSTRUCTION

86%

HOUSEHOLDS WITH A COMPUTER

HOUSEHOLDS WITH A BROADBAND SUBSCRIPTION

Source: census.gov



EIGHT CAPITALS



INDIVIDUAL

MARSHALL COUNTY HAS A GENERATIONAL WORK-FORCE OF ACTIVE LIVING INDIVIDUALS WHO ENJOY THE



NATURAL

OUTDOOR ADVENTURE WITH MILES OF SHORELINE, WILDLIFE AND BEAUTIFUL SUNSETS.



INTELLECTUAL

HIGH SKILLED WORKFORCE WITH ACCESS TO HIGHER EDUCATION AND WORKFORCE DEVELOPMENT. SKILLS USA PROGRAMS ACTIVE.



BUILT

LAND, WATER OR AIR. EASY ACCESSIBILITY. CALVERTY CITY INDUSTRIAL COMPLEX AND GROWTH ENABLING AT SOUTH-WEST ONE.



SOCIAL

MADE UP OF SELF-SUFFICIENT, PROGRESSIVE CITIES NETWORKING TO GET THINGS DONE FOR THE COMMU-NITY AS A WHOLE.



POLITICAL

ORGANIZATIONS & VOLUNTEERS ARE DRIVEN TO GUIDE THE COMMUNITY CREATING A PROMISING COUNTY FOR RESI-DENTS AND BUSINESSES ALIKE.





INNOVATIVE AND GROWTH READY COMMUNITY THAT HAS LONG BEEN HOME TO STRONG MORALS. HARD WORKERS AND RENOWNED VISIONARIES.



FINANCIAL

CREATING WEALTH, STRIVING TO INVEST FINANCIAL CAPITAL IN WAYS THAT INCREASE AND IMPROVE THE QUALITY OF LIFE FOR RESIDENTS AND BUSINESSES.

ESSENTIAL PROJECT GOALS

& SAFETY



INFRASTRUCTURE



PUBLICE HEALTH











PROGRAM	AMOUNT	STATUS
DRA	\$527,158.00	AWARDED
CDBG - CV	\$1,000,000.00	AWARDED
CDBG-DR	\$540,000.00	AWARDED
CIF	\$1,101,800.00	PENDING
LWCF	\$658,200.00	PENDING
RTP	\$325,000.00	PENDING
CIF	\$2,000,000.00	PENDING
	DRA CDBG - CV CDBG-DR CIF LWCF RTP	DRA \$527,158.00 CDBG - CV \$1,000,000.00 CDBG-DR \$540,000.00 CIF \$1,101,800.00 LWCF \$658,200.00 RTP \$325,000.00





McCracken County was established in 1825 located on the confluence of the Ohio and Tennessee River bordered by Illinois to the north and consists of 268 square miles. Paducah is the county seat and was incorporated as a City in 1830. Blending a rich history with a stable economy, healthy business climate, and outstanding schools and neighborhoods, Paducah is a thriving place for families and business. The City of Paducah has a population of 27,137 and consumes 20.75 square miles. Paducah serves a major hub for the maritime industry. Additionally, Paducah is served by four major railroad lines and direct interstate access. Paducah is also home to two regional healthcare centers, and award-winning Western Kentucky Community and Technical College, Murray State University Paducah Campus as well as University of Kentucky College of Engineering Paducah Campus.

POPULATION 2022 POPULATION CHANGE SINCE 2010 67.490 POPULATION TREND WHITE/CAUCASIAN 67,875 BLACK/AFRICAN AMERICAN 65,514 65,565 62,879 1990 HISPANIC /LATINO Multi-racial

INCOME TO THE TOTAL TOTA

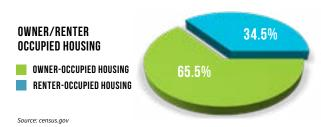
PER CAPITA INCOME MEDIAN HOUSEHOLD POVERTY RATE

17.4%

Source: statsamerica.org (EDA)

HOUSING A

MEDIAN HOME VALUE TOTAL HOUSING UNITS MEDIAN GROSS RENT \$151,500 32,254 \$777



EDUCATION 😥 LESS THAN A HIGH HIGH SCHOOL DIPLOMA OR EQUIVALENT SOME COLLEGE OR ASSOCIATES DEGREE BACHELOR'S DEGREE OR HIGHER Source: cedik.ca.uky.edu **WORKFORCE**

LABOR FORCE

29,928

UNEMPLOYMENT RATE 4.0%

Source: kystats.ky.gov

TOP 5 INDUSTRIES

HEALTHCARE & SOCIAL ASSIS. 27% RETAIL TRADE

14% ALL GOVERNMENT

CONSTRUCTION

ACCOMMODATION & FOOD SERV. 17%

COMPUTER & INTERNET USE

House Bill 320 and House Bill 382, enacted by the 2021 General Assembly. established Kentucky's Broadband Deployment Fund to assist private sector entities & governmental agencies in the cost of constructing the "last mile" of high-speed internet access to unserved & underserved households and businesses across Kentucky.

HOUSEHOLDS WITH A COMPUTER

HOUSEHOLDS WITH A **BROADBAND SUBSCRIPTION** **85**%

Paducah is a city where people can strive to reach their full potential through lifelong learning, healthy lifestyle, creativity, culture, and compassion for one another. The City's mission is to be the best city in the world through discovering innovative solutions that meet our current and future needs; provide excellent service delivery for both our internal and external customers through creating a welcoming and respectful environment; believing that every person that chooses to live, work, and play in our City matters; believing that Paducah leads through responsiveness, positive forward momentum, and a thirst

EIGHT CAPITALS 🚖



INDIVIDUAL

THE CITY OF PADUCAH & MCCRACKEN COUNTY WORKS DILIGENTLY TO DISCOVER AND CREATE INNO-VATIVE SOLUTIONS TO COMPLEX CHALLENGES AND



INTELLECTUAL

THE CITY OF PADUCAH IS HOME OF WESTERN KEN-TUCKY COMMUNITY AND TECHNICAL COLLEGE, AND HAS SATELLITE CAMPUSES FOR MURRAY STATE UNI-VERSITY AND UNIVERSITY OF KENTUCKY. THESE RE-SOURCES ASSIST WITH CREATING A STRONG WORK-FORCE, A CREATIVE ENTREPRENEUR BASE, AND AN **ENVIRONMENT FOR TECHNOLOGY TO THRIVE.**



THE CITY OF PADUCAH HAS BEEN DESIGNATED AS A UNESCO CREATIVE CITY. AND A PLACE WHERE ARTS AND CULTURE THRIVE. WITH MORE THAN 90 BUSINESSES LOCATED IN THE HEART OF DOWNTOWN PADUCAH. THERE ARE ENDLESS OPPORTUNITIES.



CULTURAL

MCCRACKEN COUNTY AND THE CITY OF PADUCAH PROMOTES DIVERSITY, EQUITY AND INCLUSION AND WORKS DILIGENTLY TO HIGHLIGHT ITS HISTORICAL PAST AND RICH CULTURE. WITH NUMEROUS CULTUR-AL RESOURCES AND ASSETS. THE COUNTY ALONG WITH THE CITY OF PADUCAH WORKS DILIGENTLY TO BRING ATTENTION AND ADD VALUE TO CONVERSA-TIONS AND EDUCATION THAT ADVANCES THE COM-



NATURAL

THE CITY OF PADUCAH HAS MORE THAN TWO DOZEN PARKS AND FACILITIES FOR THE PUBLIC TO ENJOY. THE CITY IS WORKING TO IMPROVE BICYCLE AND PEDESTRIAN ACCESS AND SAFETY THROUGHOUT THE CITY. BEING LO-CATED ON THE TENNESSEE RIVER LINE. THE CITY IS WORK-ING TO ACTIVATE AND BRING RECREATIONAL TRAFFIC TO THE TENNESSEE AND OHIO RIVERS.



BUILT

THE CITY OF PADUCAH IS WORKING TO IDENTIFY NEW IN-FILL DEVELOPMENT OPPORTUNITIES. WHILE ALSO LOOK-ING FOR NEW URBAN TERRITORIES TO EXPAND DEVELOP-MENT AND SERVICES TO.



POLITICAL

MCCRACKEN COUNTY HAS STRONG COMMUNITY LEAD-ERS WHO ARE ABLE TO COME TOGETHER AS ONE FOR THE BETTERMENT OF THIS UNIQUE COUNTY. THE CITY OF PADUCAH HAS A CITY MANAGER FORM OF GOVERNMENT, WITH A MAYOR AND FOUR CITY COMMISSIONERS WHO ARE ELECTED AT-LARGE.



FINANCIAL

THE CITY OF PADUCAH AND MCCRACKEN COUNTY HAS A DIVERSIFIED ECONOMIC BASE AND WORKFORCE. THE CITY DOES FACE THE CHALLENGE OF REDUCING THE ECONOMIC DISPARITY AMONG ITS RESIDENTS AND AN AGING WORK-

ESSENTIAL PROJECT GOALS



ECONOMIC DEVELOPMENT







3





4









ACTIVE/PENDING PROJECTS

PROJECTS	PROGRAM	AMOUNT	STATUS
JSA AIRPORT SEWER EXTENSION PROJECT	DRA	\$1,771,285.00	AWARDED
PADUCAH RIVERPORT REVITALIZATION	DRA	\$418,000.00	AWARDED



Source: census.gov

COMPREHENSIVE ECONOMIC DEVELOPMENT PLAN

COMMITTEE MEMBERS

The Comprehensive Economic Development Strategy (CEDS) is updated on a yearly basis and has a complete re-write every 5 years. Committee members are appointed by local officials to represent their county or jurisdiction. These members come together and collaborate in planning and development for their communities and the region. The CEDS is a regional economic development plan consisting of current statistics, demographics, goals and objectives to help plan for for our future and acheive economic success. We want to thank all of our committee members for their service hard work and dedication to their communities and the region.

Committee Chair

Jim Martin, Judge Executive, Fulton County

Ballard County

Hannah Chretien Terry Simmons

Calloway County

Mark Manning Chris Wooldridge Gina Winchester

Carlisle County

Jessica Galloway Nancy Henley

Fulton County

Cubb Stokes Mark Welch

Graves County

Michael Harris Jason Lemle Charles Shelby

Hickman County

Teressa Dowdy Howard Dillard

Marshall County

Greg Wiles Jessica Scillion Blair Travis

McCracken County

Bruce Wilcox John Anderson Leon Owen Jeff Parker

PADD Staff Contributors

Kyle Rodgers Mattea Mitchell Rachel Foley Stacey Courtney





CONTACT US

Phone (270) 247-7171

Address 1002 Medical Drive PO Box 588, Mayfield KY 42066

eMail Us jon.young@purchaseadd.org

Website www.purchaseadd.org